WORKSHOP 4 SUMMARY

FOR

CALIFORNIA GEOSPATIAL FRAMEWORK DRAFT DATA PLAN

July 11, 2006



Submitted To:

California Geographic Information Association 1440 Broadway Street, Suite 800 Oakland, CA 94612



Submitted By:

Michael Baker Jr., Inc. 1300 Clay St. Suite 810 Oakland, CA 94612

Challenge Us.

CALIFORNIA GEOSPATIAL FRAMEWORK WORKSHOP 4 SUMMARY

The fourth outreach workshop for the California Geospatial Framework Draft Data Plan was held on Thursday, June 29, 2006 in Oakland. The NSDI data themes were presented as potential California-centric themes and participants were asked to allocate their five selection votes among their top choices.

The majority of the fourteen workshop participants came from local or regional agencies and private companies. There was limited state and federal agency representation.

Based on participant voting (funding allocation), several data themes emerged as clear contenders as California-centric themes: Buildings and Facilities, Vegetation, Climate, Earth Cover, Flood Hazards, Street Addressing, and Cultural and Demographic Statistics. No themes overlap among this and the three previous workshops.

See Figure 1 for the total votes for each potential California-centric theme for the fourth workshop. Figures 2, 3, 4, and 5 show the number of votes from local/regional, state, federal, and private interests, respectively. Figure 6 shows the number of votes for the framework data themes.

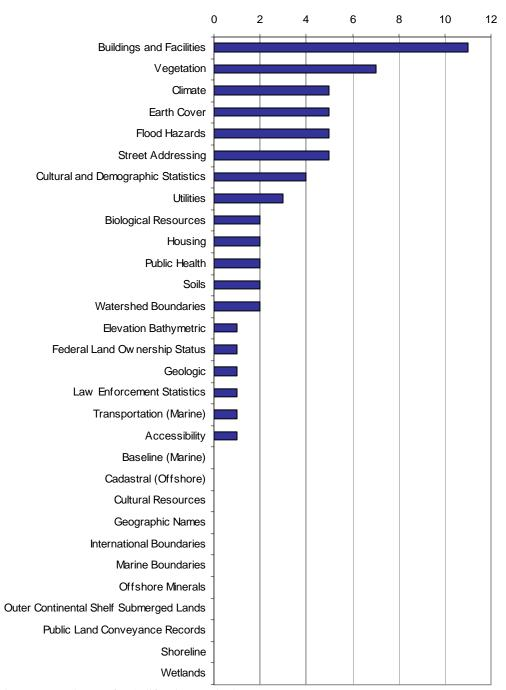


Figure 1. Total votes for California-centric themes

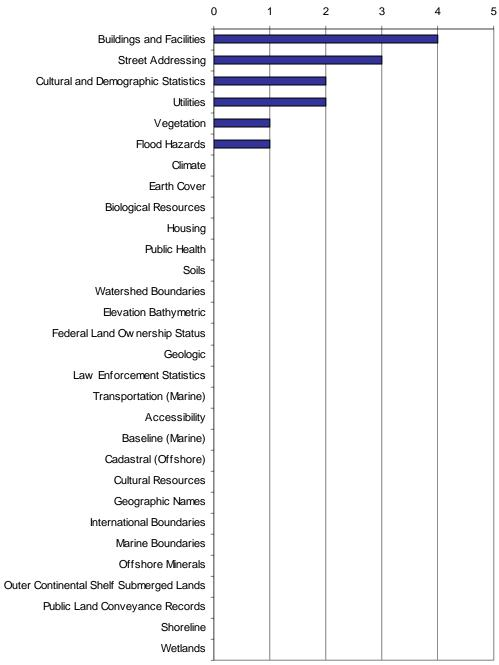


Figure 2. Local government votes for California-centric themes

State Government Votes for California-Centric Themes

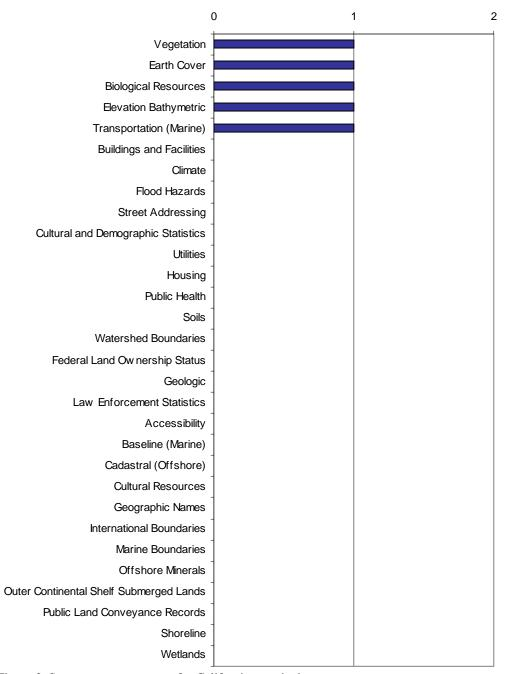


Figure 3. State government votes for California-centric themes

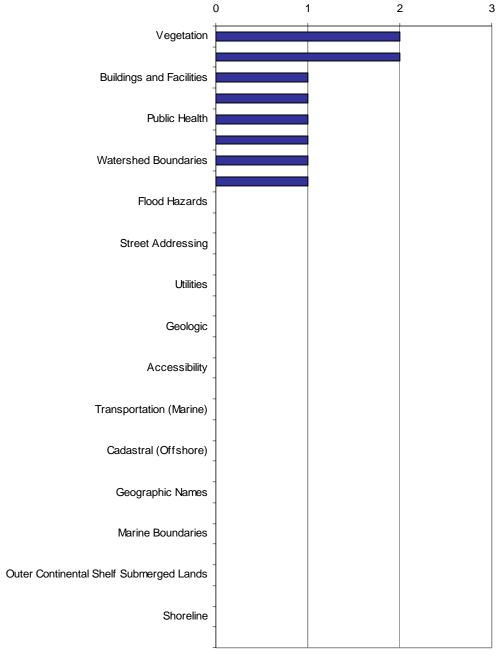


Figure 4. Federal government votes for California-centric themes

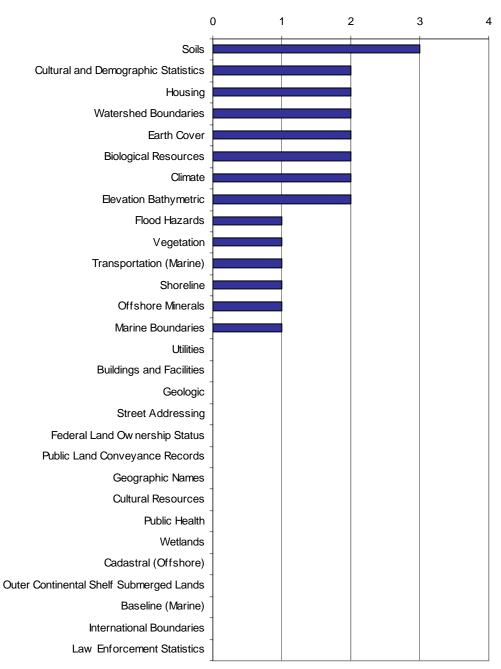


Figure 5. Private interest votes for California-centric themes

Participants were also asked to use one vote to prioritize the core data themes. The results are shown below:

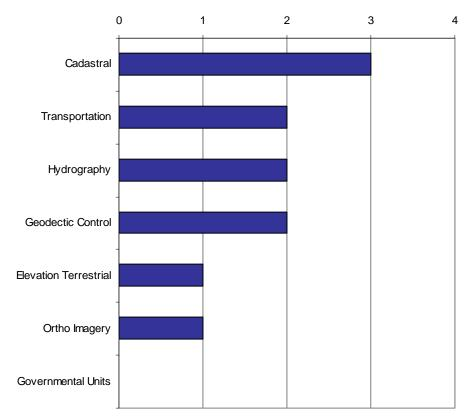


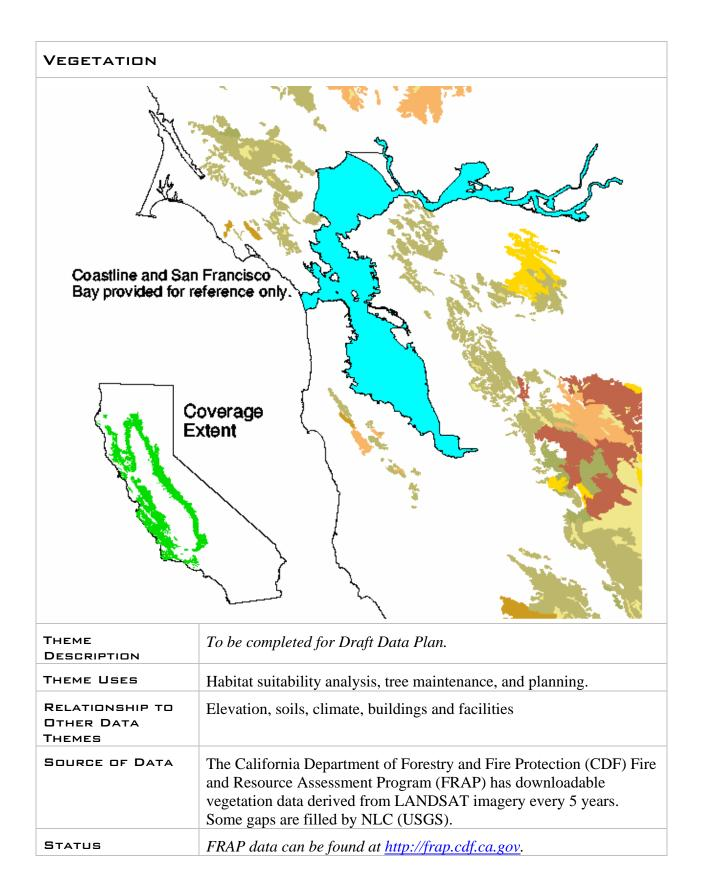
Figure 6. Total votes for core framework data themes

Notes from the fourth workshop follow. They have been captured into a generic Draft Data Plan template. Results and subsequent research will be consolidated into the Draft Data Plan. Data themes are sorted most votes to fewest. *Italic fonts indicate information that was collected through research based on input from workshop participants*.

Workshop participants, please send your comments, corrections, and additional information to: CAGeoFrame@mbakercorp.com.

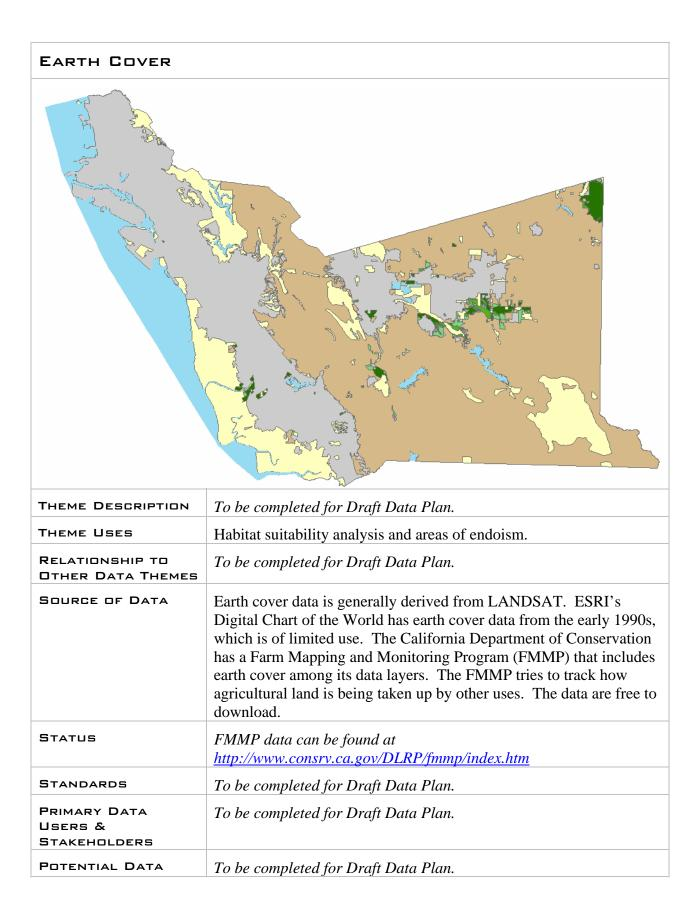
CALIFORNIA-CENTRIC THEMES

BUILDINGS AND FACILITIES		
THEME DESCRIPTION	To be completed for Draft Data Plan.	
THEME USES	Identifying low density areas for urban infill, emergency management services, siting public transportation, and inventory of campus facilities.	
RELATIONSHIP TO OTHER DATA THEMES	Street addressing, utilities, and cadastral	
SOURCE OF DATA	This data is generally maintained at the county level. Building permits are a potential source. Risk management insures may be a private source of data.	
STATUS	To be completed for Draft Data Plan.	
STANDARDS	To be completed for Draft Data Plan.	
PRIMARY DATA USERS & STAKEHOLDERS	To be completed for Draft Data Plan.	
POTENTIAL DATA HOSTS	To be completed for Draft Data Plan.	
COMMENTS	To be completed for Draft Data Plan.	



VEGETATION	
STANDARDS	To be completed for Draft Data Plan.
PRIMARY DATA USERS & STAKEHOLDERS	To be completed for Draft Data Plan.
POTENTIAL DATA HOSTS	To be completed for Draft Data Plan.
COMMENTS	To be completed for Draft Data Plan.

CLIMATE		
THEME DESCRIPTION	To be completed for Draft Data Plan.	
THEME USES	Species prediction distribution models, real estate (info for buyers), water conservation (zero-scaping), fire behavior modeling, and construction planning.	
RELATIONSHIP TO OTHER DATA THEMES	To be completed for Draft Data Plan.	
SOURCE OF DATA	WorldClim is a free online source of interpolated climate data for 1950 through 1990 with a spatial resolution of one square kilometer. Permission is required for redistribution or commercial use of WorldClim data. NASA and NOAA are potential sources of higher resolution climate data.	
STATUS	WorldClim can be found at http://www.worldclim.org.	
STANDARDS	To be completed for Draft Data Plan.	
PRIMARY DATA USERS & STAKEHOLDERS	To be completed for Draft Data Plan.	
POTENTIAL DATA HOSTS	To be completed for Draft Data Plan.	
COMMENTS	This is a very local issue and it is hard to track even at the county level.	

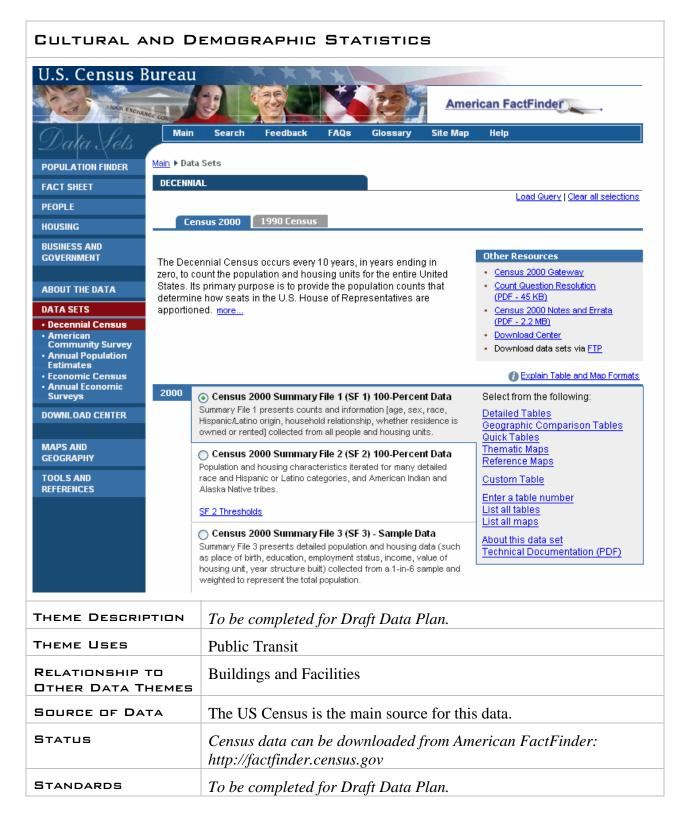


EARTH COVER	
Hosts	
COMMENTS	To be completed for Draft Data Plan.

STREET ADDRESSING	
THEME DESCRIPTION	To be completed for Draft Data Plan.
THEME USES	E-911
RELATIONSHIP TO OTHER DATA THEMES	Buildings and facilities, and transportation
SOURCE OF DATA	Phone companies have data that they do not share with the public. Most street addressing data is from third-party commercial resources. The Metropolitan Transportation Commission (MTC) was trying to collect this data at the regional level by licensing commercial datasets. The Alameda County Sheriff is creating point address data for the county.
STATUS	To be completed for Draft Data Plan.
STANDARDS	To be completed for Draft Data Plan.
PRIMARY DATA USERS & STAKEHOLDERS	To be completed for Draft Data Plan.
POTENTIAL DATA HOSTS	To be completed for Draft Data Plan.
COMMENTS	To be completed for Draft Data Plan.

FLOOD HAZARDS Mapping INFORMATION PLATFORM **FEMA** Basic Advanced Home » Map Viewer » Basic 0 Geocoder Map Viewer Map Legend Click and drag on map to zoom to a location AK HI PR & VI Address: santa barbara State: Zip: VE VE SANTA BARBARA Refresh Map **Advisory Map Information** THEME DESCRIPTION To be completed for Draft Data Plan. THEME USES Flood insurance, conservation reserve program, construction, dam inundation areas, and mitigation RELATIONSHIP TO Elevation, cadastral, and buildings and facilities OTHER DATA THEMES SOURCE OF DATA FEMA is the main source for flood hazard data.

CORE FRAMEWORK THEMES



CULTURAL AND DEMOGRAPHIC STATISTICS	
PRIMARY DATA USERS & STAKEHOLDERS	To be completed for Draft Data Plan.
POTENTIAL DATA HOSTS	To be completed for Draft Data Plan.
COMMENTS	To be completed for Draft Data Plan.