

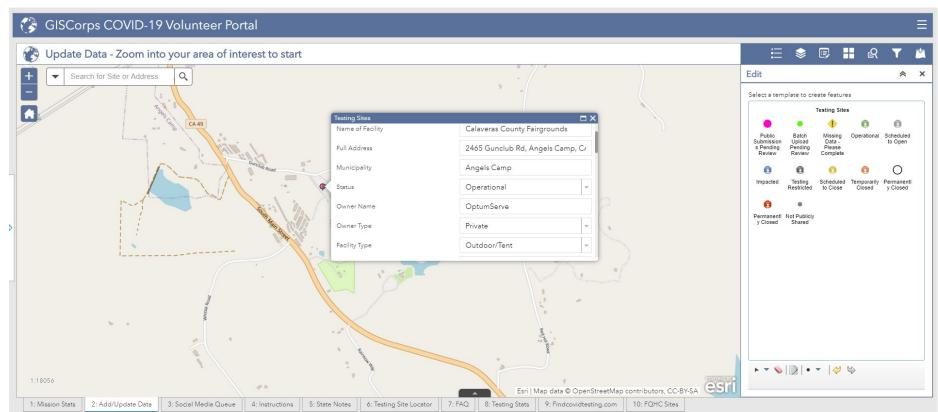


Volunteer effort to compile a nationwide COVID-19 testing site layer in partnership with Esri's Disaster Response Program.



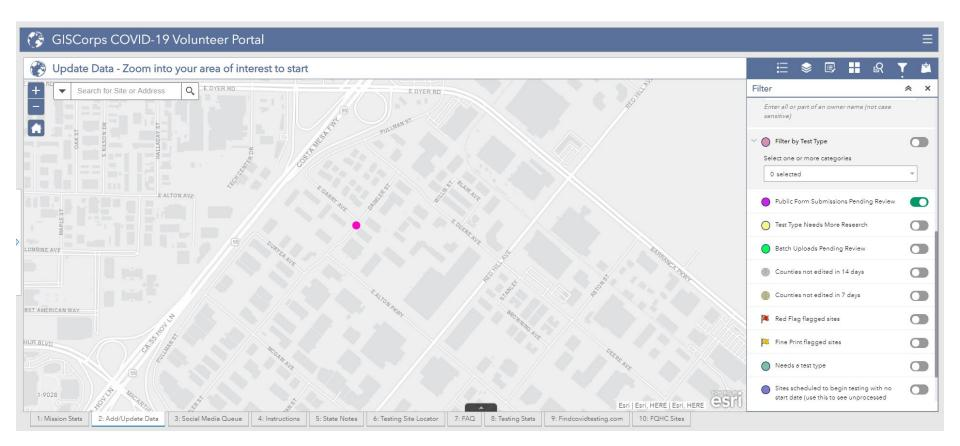






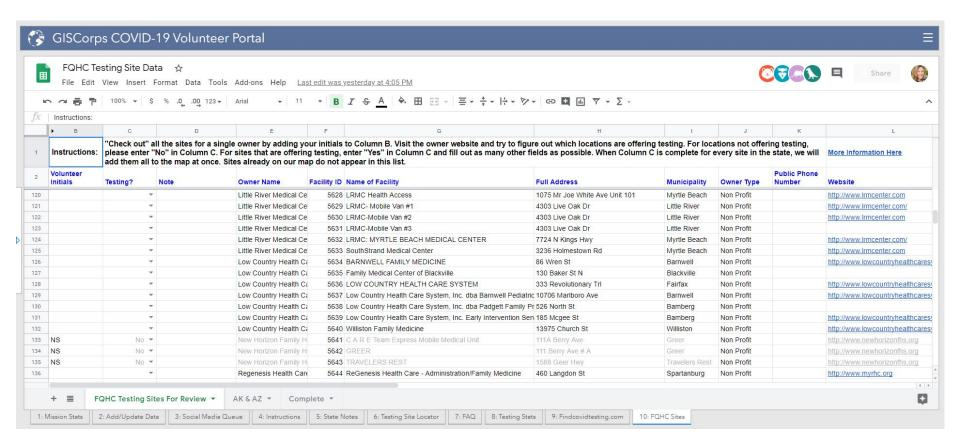










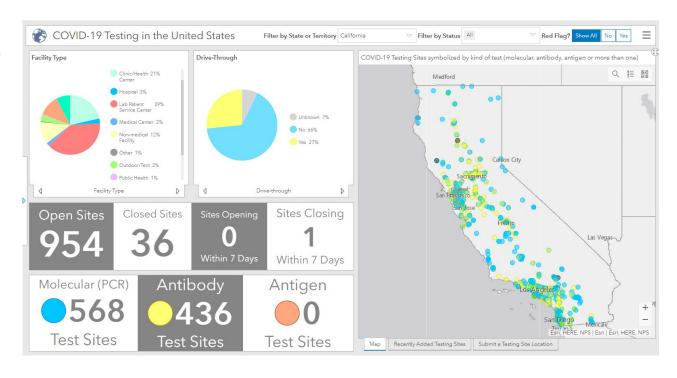






Stats

- Data created by 275 volunteers
- About 9,000 public testing sites so far
- 800+ submissions
 via our public
 Survey123 form
- Lots of bulk data imports



Averaging around 300K requests per day with a one-day record of 1.1M requests.





Links

- GISCorps Resources Hub: https://covid-19-giscorps.hub.arcgis.com/
- Public Testing Site Locator app: https://bit.ly/2QTtlgS
- COVID-19 Testing in the United States dashboard: https://arcg.is/10mj4C
- Public form for adding or updating testing sites: https://arcg.is/10S1ib
- GISCorps Website: <u>www.giscorps.org</u>